Oxon Run Community Solar Site Photos

6274 Lots 800, 801 and 802

Prepared for the District of Columbia by GRID Alternatives Mid-Atlantic

Board of Zoning Adjustment
District of Columbia
CASE NO.19971
EXHIBIT NO.3



View of site as seen from South Capitol Street




Additional view of site as seen from South Capitol Street



Final view of site as seen from South Capitol Street




View of site as seen from Rite Aid parking area




View of into stream buffer from 1st St. SW



Additional photo from 1st St. SW: Site is fully obscured by growth and Oxon Run creek



View of site from Oxon Run Drive – Maryland view



Additional photo from Oxon Run Drive (Maryland): Site is fully obscured by growth and Oxon Run creek